# **Ranch Park Community Profile 2019**



Located south of the City Centre, Ranch Park covers 306 hectares (756 acres) and is home to almost 8,000 people.

Development of the primarily single-family residential Ranch Park began in the 1950s, expanding through the next few decades as new subdivisions were created. Early phases of Ranch Park had a western theme with street names such as Wagon Wheel Circle and Saddle Street.

Commercial activities within the Ranch Park area are limited and focused near the intersection of Westwood Street and Dewdney Trunk Road; however, an extensive variety of commercial retail and service uses are easily accessed nearby in the City Centre and in Central Coquitlam.

Neighbourhood parks are conveniently located in Ranch Park, including trails, a playground and tennis courts at Mariner Park. Residents also enjoy the proximity to Mundy Park and its 179 hectares of urban forest.

Coquitlam is one of the fastest-growing municipalities in British Columbia, home to 139,284 people (based on the 2016 Census).

### **Ranch Park Quick Facts**

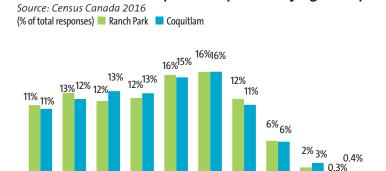
- > Population: 7,925
- > Average Household Income: \$113,460
- > 57% post-secondary education
- > 20% of residents speak a language other than English at home





## Ranch Park compared to All of Coquitlam

### 2016 Ranch Park vs. Coquitlam Population by Age Group



### 2016 Ranch Park vs. Coquitlam Top 10 Labour Force by Industry

20 - 29

30 - 39

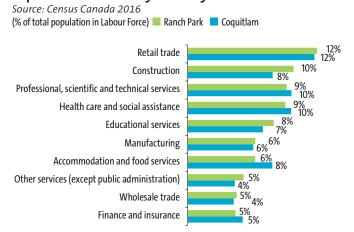
40 - 49

50 - 59

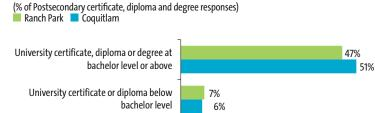
60 - 69

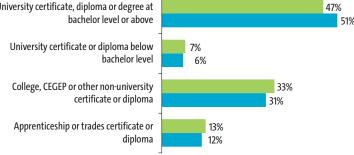
70 - 79

80-89



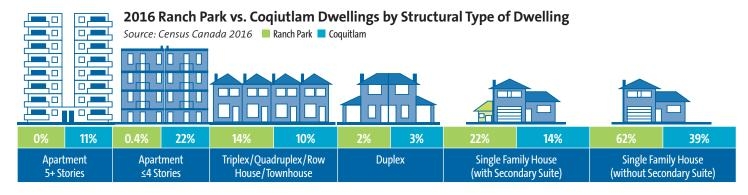
### 2016 Ranch Park vs. Coquitlam Education by Degree Source: Census Canada 2016





### 2016 Ranch Park vs. Coquitlam Top 10 Languages Spoken Most Often at Home





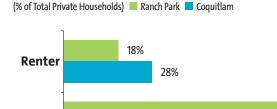
83%

72%

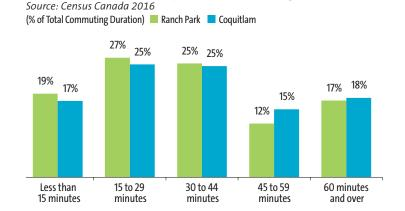
### 2016 Ranch Park vs. Coquitlam **Dwellings by Tenure**

Source: Census Canada 2016

Owner



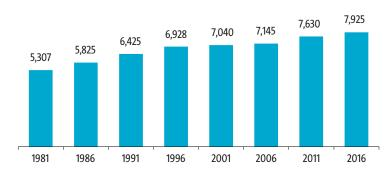
### 2016 Ranch Park vs. Coquitlam Commuting Duration



### Ranch Park 2006 vs. 2016

### 1981 - 2016 Ranch Park Population Count

Source: Census Canada 1981, 1986,1991, 1996, 2001, 2006, 2011, 2016

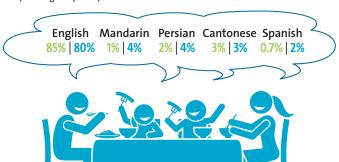


## 2015 Ranch Park vs. Coquitlam and Metro Vancouver Household Income Statistics



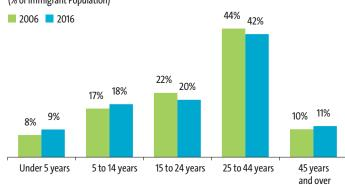
### 2006 vs. 2016 Ranch Park Top 5 Languages Spoken Most Often at Home

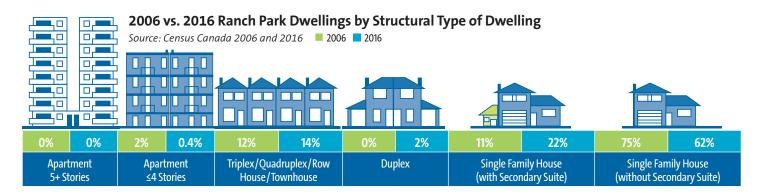
Source: Census Canada 2006 and 2016 (% of single responses) ■ 2006 ■ 2016



## 2006 vs. 2016 Ranch Park Immigrant Population by Age at Immigration


Source: Census Canada 2006 and 2016 (% of Immigrant Population)





### 2006 vs. 2016 Ranch Park Transportation

Source: Census Canada 2006 and 2016 (% of Total Main Mode of Commuting) ■ 2006 ■ 2016



# Did you know?

Ranch Park has numerous streets with westernthemed names (e.g. Lazy A, Wagon Wheel, Saddle).

# Ranch Park - Map

